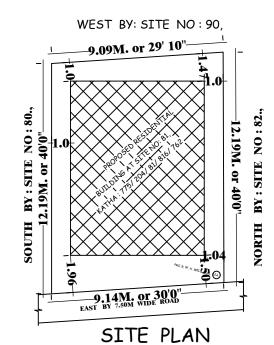
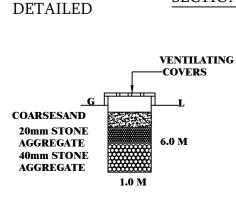


TERRACE FLOOR PLAN,.



**SCALE** 1: 200

# PARAPET WALL., R. C. C. ROOF SLAB., R. C. C. CHEJJA& R. C. C. -LINTEL., 0, 15 M.tk., T. M. B. WALL., R. C. C. ROOF SLAB. R. C. G. CHEJJA& R. C. C. -LINTEL., 0.15 M.tk., T. M. B. WALL.,



FOUNDATION TO

STAR HEAD ROOM .

### **CROSS SECTION OF RAIN WATER** HARVESTING WELL. ( DRAWING NOT TO SCALE. )

Block USE/SUBUS	SE Details
Block Name	5

Block USE/SUBUSE Details									
Block Name	Block Use	Block SubUse	Block Structure	Block Land Use Category					
A (ASHA PUNEETH)	Residential	Plotted Resi development	Bldg upto 11.5 mt. Ht.	R					

**ELEVATION** 

# Required Parking(Table 7a)

rtequired Farking (Table Fa)								
	Type	Гуре SubUse	Type Cylules Area Units		Car			
	Туре		(Sq.mt.)	Reqd.		Reqd./Unit	Reqd.	Prop.
A (ASHA PUNEETH)	Residential	Plotted Resi development	50 - 225	1	-	1	1	-
	Total :		-	-	-	-	1	1

# Parking Check (Table 7b)

Vehicle Type	Reqd.		Achieved		
	No.	Area (Sq.mt.)	No.	Area (Sq.mt.)	
Car	1	13.75	1	13.75	
Total Car	1	13.75	1	13.75	
TwoWheeler	-	13.75	0	0.00	
Other Parking	-	-	-	13.19	
Total		27.50	26.94	•	

# **FAR &Tenement Details**

UserDefinedMetric (680.00 x 560.00MM)

Block	No. of Same Bldg	Total Built Up Area (Sq.mt.)	Deductions (Area in Sq.mt.)		Proposed FAR Area (Sq.mt.)	Total FAR Area (Sq.mt.)	Tnmt (No.)
			StairCase	Parking	Resi.		
A (ASHA PUNEETH)	1	206.27	32.20	26.94	147.13	147.13	01
Grand Total:	1	206.27	32.20	26.94	147.13	147.13	1.00

# Block : A (ASHA PUNEETH)

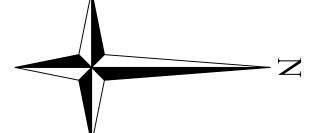
SECTION AT AA

2.0011 11 1 (7 101 11						
Floor Name	Total Built Up	Deductions (Area in Sq.mt.)		Proposed FAR Area (Sq.mt.)	Total FAR Area	Tnmt (No.)
	Area (Sq.mt.)	StairCase	Parking	Resi.	(Sq.mt.)	
Terrace Floor	10.60	10.60	0.00	0.00	0.00	00
Second Floor	65.22	7.20	0.00	58.02	58.02	00
First Floor	65.22	7.20	0.00	58.02	58.02	00
Ground Floor	65.23	7.20	26.94	31.09	31.09	01
Total:	206.27	32.20	26.94	147.13	147.13	01
Total Number of Same Blocks	1					
Total:	206.27	32.20	26.94	147.13	147.13	01

# SCHEDULE OF JOINERY:

BLOCK NAME	NAME	LENGTH	HEIGHT	NOS
A (ASHA PUNEETH)	D2	0.75	2.10	05
A (ASHA PUNEETH)	D1	0.90	2.10	03
A (ASHA PUNEETH)	D1/1	0.90	2.10	03
A (ASHA PUNEETH)	D1/2	0.90	2.10	02
A (ASHA PUNEETH)	ED	1.00	2.10	01

SCHEDULE OF JOINERY:								
BLOCK NAME	NAME	LENGTH	HEIGHT	NOS				
A (ASHA PUNEETH)	W3	1.00	1.20	06				
A (ASHA PUNEETH)	V	1.00	1.20	03				
A (ASHA PUNEETH)	W	1.52	1.20	12				
A (ASHA PUNEETH)	W4	1.52	1.20	01				
A (ASHA PUNEETH)	W8	1.80	1.20	12				



### Approval Condition:

This Plan Sanction is issued subject to the following conditions:

1. Sanction is accorded for the Residential Building at 775/ 204/ 81/ 816/ 762 , HALAGEVADERAHALLI, KENGERI, RAJARAJESHWARI NAGARA, BENGALURU, Bangalore. a). Consist of 1Ground + 2 only.

2. Sanction is accorded for Residential use only. The use of the building shall not be deviated to any

3.26.94 area reserved for car parking shall not be converted for any other purpose. 4.Development charges towards increasing the capacity of water supply, sanitary and power main has to be paid to BWSSB and BESCOM if any.

5. Necessary ducts for running telephone cables, cubicles at ground level for postal services & space for dumping garbage within the premises shall be provided.

6. The applicant shall INSURE all workmen involved in the construction work against any accident / untoward incidents arising during the time of construction. 7. The applicant shall not stock any building materials / debris on footpath or on roads or on drains.

The debris shall be removed and transported to near by dumping yard. 8. The applicant shall maintain during construction such barricading as considered necessary to prevent dust, debris & other materials endangering the safety of people / structures etc. in

& around the site. 9. The applicant shall plant at least two trees in the premises.

10.Permission shall be obtained from forest department for cutting trees before the commencement

11.License and approved plans shall be posted in a conspicuous place of the licensed premises. The building license and the copies of sanctioned plans with specifications shall be mounted on

a frame and displayed and they shall be made available during inspections. 12. If any owner / builder contravenes the provisions of Building Bye-laws and rules in force, the Architect / Engineer / Supervisor will be informed by the Authority in the first instance, warned in the second instance and cancel the registration if the same is repeated for the third time. 13.Technical personnel, applicant or owner as the case may be shall strictly adhere to the duties and

responsibilities specified in Schedule - IV (Bye-law No. 3.6) under sub section IV-8 (e) to (k). 14. The building shall be constructed under the supervision of a registered structural engineer. 15.On completion of foundation or footings before erection of walls on the foundation and in the case of columnar structure before erecting the columns "COMMENCEMENT CERTIFICATE" shall be obtained. 16.Drinking water supplied by BWSSB should not be used for the construction activity of the building.

17. The applicant shall ensure that the Rain Water Harvesting Structures are provided & maintained in good repair for storage of water for non potable purposes or recharge of ground water at all times having a minimum total capacity mentioned in the Bye-law 32(a). 18.If any owner / builder contravenes the provisions of Building Bye-laws and rules in force, the

authority will inform the same to the concerned registered Architect / Engineers / Supervisor in the

first instance, warn in the second instance and cancel the registration of the professional if the same 19. The Builder / Contractor / Professional responsible for supervision of work shall not shall not materially and structurally deviate the construction from the sanctioned plan, without previous approval of the authority. They shall explain to the owner s about the risk involved in contravention

of the provisions of the Act, Rules, Bye-laws, Zoning Regulations, Standing Orders and Policy Orders of the BBMP 20.In case of any false information, misrepresentation of facts, or pending court cases, the plan

sanction is deemed cancelled. Special Condition as per Labour Department of Government of Karnataka vide ADDENDUM

Applicant / Builder / Owner / Contractor and the construction workers working in the construction site with the "Karnataka Building and Other Construction workers Welfare Board"should be strictly adhered to

(HosadaaqiHoodike) Letter No. LD/95/LET/2013, dated: 01-04-2013 :

2.The Applicant / Builder / Owner / Contractor should submit the Registration of establishment and list of construction workers engaged at the time of issue of Commencement Certificate. A copy of the same shall also be submitted to the concerned local Engineer in order to inspect the establishment and ensure the registration of establishment and workers working at construction site or work place. 3. The Applicant / Builder / Owner / Contractor shall also inform the changes if any of the list of

4.At any point of time No Applicant / Builder / Owner / Contractor shall engage a construction worker in his site or work place who is not registered with the "Karnataka Building and Other Construction

1.Accommodation shall be provided for setting up of schools for imparting education to the children o f construction workers in the labour camps / construction sites. 2.List of children of workers shall be furnished by the builder / contractor to the Labour Department

which is mandatory. 3. Employment of child labour in the construction activities strictly prohibited.

4. Obtaining NOC from the Labour Department before commencing the construction work is a must. 5.BBMP will not be responsible for any dispute that may arise in respect of property in question.

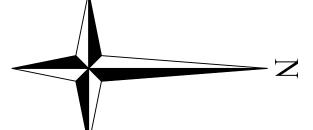
6.In case if the documents submitted in respect of property in question is found to be false or fabricated, the plan sanctioned stands cancelled automatically and legal action will be initiated.

The plans are approved in accordance with the acceptance for approval by the Assistant Director of town planning (RR NAGAR) on date:08/07/2020 vide Ip number: BBMP/Ad.Com/RJH/ 0295/20-21 subject to terms and conditions laid down along with this building plan approval.

This approval of Building plan/ Modified plan is valid for two years from the date of issue of plan and building licence by the competent authority.

ASSISTANT DIRECTOR OF TOWN PLANNING (RR NAGAR )

BHRUHAT BENGALURU MAHANAGARA PALIKE



### Color Notes **COLOR INDEX**

PLOT BOUNDARY ABUTTING ROAD

PROPOSED WORK (COVERAGE AREA) EXISTING (To be retained)

EXISTING (To be demolished)

	<u> </u>			
AREA STATEMENT (BBMP)	VERSION NO.: 1.0.13			
	VERSION DATE: 26/06/2020	VERSION DATE: 26/06/2020		
PROJECT DETAIL:	•			
Authority: BBMP	Plot Use: Residential			
Inward_No: BBMP/Ad.Com./RJH/0295/20-21	Plot SubUse: Plotted Resi develop	oment		
Application Type: Suvarna Parvangi	Land Use Zone: Residential (Main)			
Proposal Type: Building Permission	Plot/Sub Plot No.: 775/ 204/ 81/ 8	16/ 762		
Nature of Sanction: NEW	Khata No. (As per Khata Extract):			
Location: RING-III	Locality / Street of the property: H. RAJARAJESHWARI NAGARA, E	ALAGEVADERAHALLI, KENGERI, BENGALURU		
Building Line Specified as per Z.R: NA				
Zone: Rajarajeshwarinagar				
Ward: Ward-160				
Planning District: 301-Kengeri				
AREA DETAILS:	·	SQ.MT.		
AREA OF PLOT (Minimum)	(A)	110.89		
NET AREA OF PLOT	(A-Deductions)	110.89		
COVERAGE CHECK	·	•		
Permissible Coverage area		83.16		
Proposed Coverage Area (5	58.82 %)	65.22		
Achieved Net coverage are	a ( 58.82 % )	65.22		
Balance coverage area left	( 16.18 % )	17.94		
FAR CHECK		•		
Permissible F.A.R. as per ze	oning regulation 2015 ( 1.75 )	194.05		
Additional F.A.R within Ring	I and II ( for amalgamated plot - )	0.00		
Allowable TDR Area (60% o	of Perm.FAR )	0.00		
Premium FAR for Plot within	n Impact Zone ( - )	0.00		
Total Perm. FAR area ( 1.75	5)	194.05		
Residential FAR (100.00%)	147.13			
Proposed FAR Area	147.13			
Achieved Net FAR Area (1.	33)	147.13		
Balance FAR Area ( 0.42 )		46.92		
BUILT UP AREA CHECK		'		
Proposed BuiltUp Area		206.27		
Achieved BuiltUp Area		206.27		

### Approval Date: 07/08/2020 11:31:56 AM

### Payment Details

Sr No.	Challan Number	Receipt Number	Amount (INR)	Payment Mode	Transaction Number	Payment Date	Remark
1	BBMP/4209/CH/20-21	BBMP/4209/CH/20-21	937.4	Online	10539647591	06/18/2020 2:20:02 PM	-
	No.	Head			Amount (INR)	Remark	
	1	Scrutiny Fee			937.4	-	

# UnitBUA Table for Block :A (ASHA PUNEETH)

FLOOR	Name	UnitBUA Type	UnitBUA Area	Carpet Area	No. of Rooms	No. of Tenement
FIRST FLOOR PLAN	SPLIT 01	FLAT	0.00	0.00	6	0
SECOND FLOOR PLAN	SPLIT 01	FLAT	0.00	0.00	6	0
GROUND FLOOR PLAN	SPLIT 01	FLAT	168.33	18.03	4	1
Total:	-	-	168.33	18.03	16	1

OWNER / GPA HOLDER'S SIGNATURE

OWNER'S ADDRESS WITH ID NUMBER & CONTACT NUMBER

Sri. D. J. PUNEETH and Smt. ASHA. K. S. NO: 388, 6th MAIN, near Maruthi Nursing Home, 3rd BLOCK, 3rd STAGE, BASAVESHWARA NAGARA,



ARCHITECT/ENGINEER /SUPERVISOR 'S SIGNATURE

K.B.Ranganath #1008, 8B Main Road, 3rd Stage, 3rd Block, Basaveshwarnagar/n#1008, 8B Main Road, 3rd Stage, 3rd Block Basaveshwarnagar BCC/BL-3.6/E-3135/07-08

PLAN SHOWING THE PROPOSED RESIDENTIAL BUILDING AT SITE NO : 81, KATHA NO : 775/ 204/ 81/ 816/ 762, HALAGEVADERA HALLI,KENGERI, RAJARAJESHWARI NAGARA, BENGALURU IN NEW BBMP

WARD NO: 160.,

125504278-18-06-2020 DRAWING TITLE:

10-50-54\$\_\$W160ASHAPUNEETH

SHEET NO: